Introduced by _		
First Reading	Second Reading	
Ordinance No.	Council Bill No	B 307-13

AN ORDINANCE

vacating a sewer easement on Lot 102 within The Village at Wyndham Ridge, Plat No. 1-A, located on the east side of Scott Boulevard and south of Thornbrook Terrace; directing the City Clerk to have a copy of this ordinance recorded; and fixing the time when this ordinance shall become effective.

BE IT ORDAINED BY THE COUNCIL OF THE CITY OF COLUMBIA, MISSOURI, AS FOLLOWS:

SECTION 1. The City Council finds and determines that a certain sewer easement on Lot 102 within The Village at Wyndham Ridge, Plat No. 1-A, located on the east side of Scott Boulevard and south of Thornbrook Terrace, more particularly described as follows:

A STRIP OF LAND LOCATED IN THE NORTHWEST QUARTER OF SECTION 4, TOWNSHIP 47 NORTH, RANGE 13 WEST, COLUMBIA, BOONE COUNTY, MISSOURI AND BEING PART OF THE LAND DESCRIBED BY THE TRUSTEES DEED RECORDED IN BOOK 2804, PAGE 11 AND BEING PART OF LOT 102 OF THE VILLAGE AT WYNDHAM RIDGE, PLAT NO. 1-A, RECORDED IN BOOK 4197, PAGE 82, AND BEING MORE PARTICULARLY DESCRIBED AS FOLLOWS:

COMMENCING ON THE EAST RIGHT-OF-WAY LINE OF SCOTT BOULEVARD AT THE SOUTHWEST CORNER OF SAID LOT 102 OF THE VILLAGE AT WYNDHAM RIDGE, PLAT NO. 1-A, AND WITH SAID EAST RIGHT-OF-WAY LINE AND THE WEST LINE OF SAID LOT 102, N 0°16'50"W, 38.39 FEET TO THE POINT OF BEGINNING:

THENCE FROM THE POINT OF BEGINNING AND LEAVING SAID WEST LINE, SAID STRIP BEING 16.00 FEET WIDE AND LYING 8.00 FEET ON BOTH SIDES OF THE FOLLOWING DESCRIBED CENTERLINE, N 83°55'15"E, 175.10 FEET TO THE EAST LINE OF SAID LOT 102 AND THE END OF THIS DESCRIBED CENTERLINE.

is in excess and surplus to the needs of the City and is hereby vacated.

	authorized and directed to cause a copy of of the Recorder of Deeds of Boone County,
SECTION 3. This ordinance shall be passage.	e in full force and effect from and after its
PASSED this day of	, 2013.
ATTEST:	
City Clerk	Mayor and Presiding Officer
APPROVED AS TO FORM:	

City Counselor



Source: Community Development - Planning A

To: City Council

From: City Manager and Staff

Council Meeting Date:

Oct 21, 2013

Re:

The Village at Wyndham Ridge Plat No. 1-A - easement vacation request (Case #13-189)

EXECUTIVE SUMMARY:

A request by Mill Creek Manor, Inc. to vacate a sewer easement on Lot 102 of The Village at Wyndham Ridge, Plat No. 1-A. The subject site is located on the east side of Scott Boulevard, approximately 100 feet south of Thornbrook Terrace. (Case # 13-189)

DISCUSSION:

The request is to vacate a sewer easement that is not in use and is not needed.

A letter from the applicant's surveyor is attached, along with locator maps and a description of the easement to be vacated.

FISCAL IMPACT:

None.

VISION IMPACT:

http://www.gocolumbiamo.com/Council/Meetings/visionimpact.php

None.

SUGGESTED COUNCIL ACTIONS:

Approval of the requested easement vacation

FISCAL and VISION NOTES:								
City Fiscal Impact Enter all that apply		Program Impact		Mandates				
City's current net FY cost	\$0.00	New Program/ Agency?	No	Federal or State mandated?	No			
Amount of funds already appropriated	\$0.00	Duplicates/Epands an existing program?	No	Vision Implementation impact				
Amount of budget amendment needed	\$0.00	Fiscal Impact on any local political subdivision?	No	Enter all that apply: Refer to Web site				
Estimated 2 yea	Estimated 2 year net costs: Resources Required		uired	Vision Impact?	No			
One Time	\$0.00	Requires add'l FTE Personnel?	No	Primary Vision, Strategy and/or Goal Item #	N/A			
Operating/ Ongoing	\$0.00	Requires add'l facilities?	No	Secondary Vision, Strategy and/or Goal Item #	N/A			
		Requires add'l capital equipment?	No	Fiscal year implementation Task #	N/A			



2608 North Stadium Boulevard Columbia, Missouri 65202 (573) 447-0292

September 11, 2013

Tim Teddy, Director Development Services City of Columbia PO Box 6015 Columbia, MO 65205

Mr. Teddy,

I am writing you on behalf of our client Mill Creek Manor, Inc., that you and your staff will process and review the attached request to vacate an easement crossing lot 102 of the Village at Wyndham Ridge Plat No, 1-A. The parcel number is 20-200-00-10-068.00. The replat of this lot was created to accommodate single family housing instead of the PUD housing options originally proposed. There isn't any infrastructure built in this easement and we have designed the utilities to an alternative location on subsequent plans. This easement is no longer needed and will not be needed.

Thank you for your attention in this matter. If you have any questions or need anything further, please feel free to let me know. Hope all is well.

Sincerely,

Crockett Engineering Consultants, LLC

I Syl to

David T. Butcher, PLS





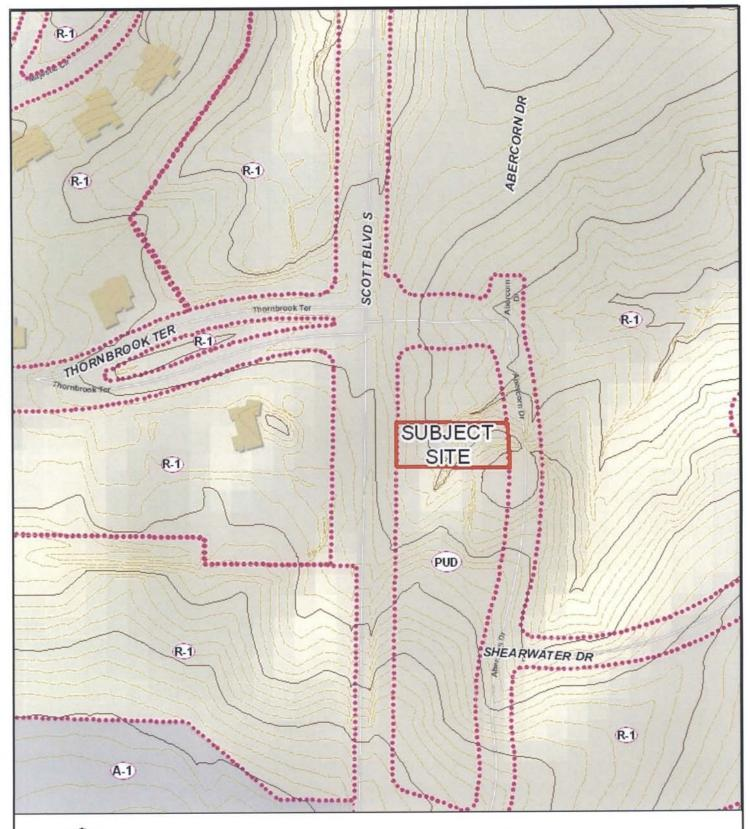
13-189: Village at Wyndham Ridge Plat No. 1-A Lot 102 Easement Vacation

Parcel Data Source: Boone County Assessor






Produced By the City of Columbia - Community Development Department





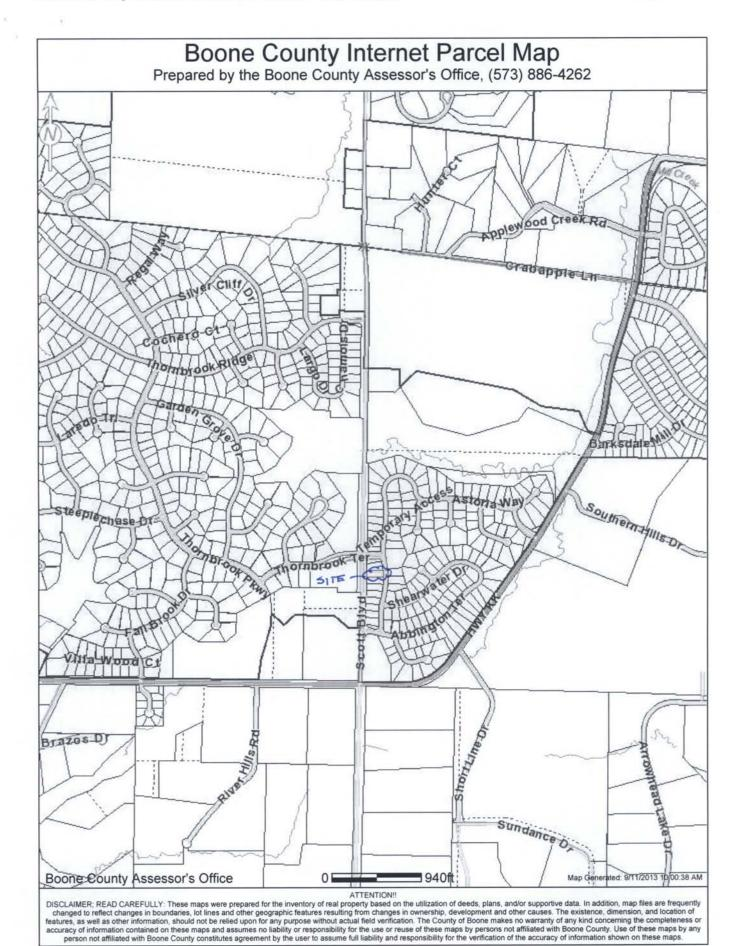
13-189: Village at Wyndham Ridge Plat No. 1-A Lot 102 Easement Vacation

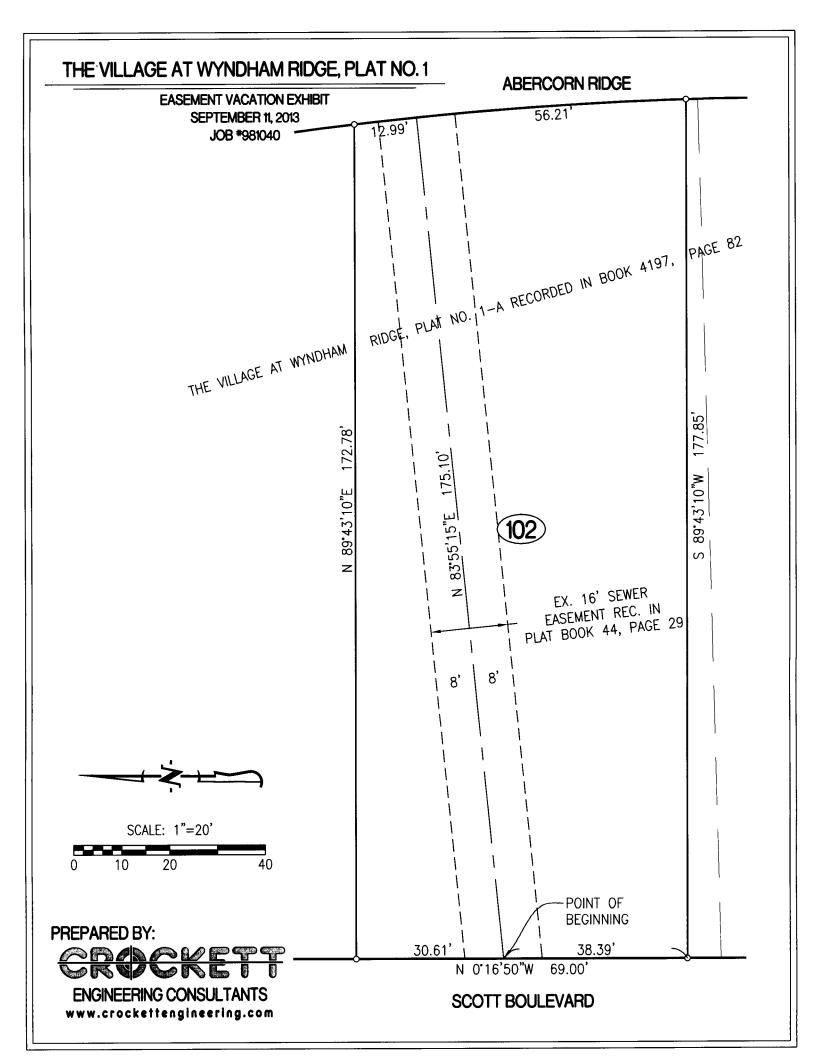
Parcel Data Source: Boone County Assessor





Produced By the City of Columbia - Community Development Department





DESCRIPTION OF SEWER EASEMENT VACATION – THE VILLAGE AT WYNDHAM RIDGE #1-A FOR FRED OVERTON JOB # 981040

SEPTEMBER 10, 2013

A STRIP OF LAND LOCATED IN THE NORTHWEST QUARTER OF SECTION 4, TOWNSHIP 47 NORTH, RANGE 13 WEST, COLUMBIA, BOONE COUNTY, MISSOURI AND BEING PART OF THE LAND DESCRIBED BY THE TRUSTEES DEED RECORDED IN BOOK 2804, PAGE 11 AND BEING PART OF LOT 102 OF THE VILLAGE AT WYNDHAM RIDGE, PLAT NO. 1-A, RECORDED IN BOOK 4197, PAGE 82, AND BEING MORE PARTICULARLY DESCRIBED AS FOLLOWS:

COMMENCING ON THE EAST RIGHT-OF-WAY LINE OF SCOTT BOULEVARD AT THE SOUTHWEST CORNER OF SAID LOT 102 OF THE VILLAGE AT WYNDHAM RIDGE, PLAT NO. 1-A, AND WITH SAID EAST RIGHT-OF-WAY LINE AND THE WEST LINE OF SAID LOT 102, N 0°16′50″W, 38.39 FEET TO THE POINT OF BEGINNING:

THENCE FROM THE POINT OF BEGINNING AND LEAVING SAID WEST LINE, SAID STRIP BEING 16.00 FEET WIDE AND LYING 8.00 FEET ON BOTH SIDES OF THE FOLLOWING DESCRIBED CENTERLINE, N 83°55'15"E, 175.10 FEET TO THE EAST LINE OF SAID LOT 102 AND THE END OF THIS DESCRIBED CENTERLINE.

DAVID T. BUTCHER, PLS-2002014095

DATE